RAIL ALIGNMENT AND BENEFITS (RAB) STUDY IMPLEMENTATION UPDATE



Planning Commission October 21, 2021

11111

1



- 1. RAB Study Overview & Review for Racial & Social Equity
- 2. Southeast Rail Station Study (SERSS)
 - Background
 - Station Alternatives
 - Outreach
- 3. 4th & King Railyards Planning
 - Interagency Working Group
 - Caltrain/Prologis Preliminary Business Case

RAB STUDY OVERVIEW

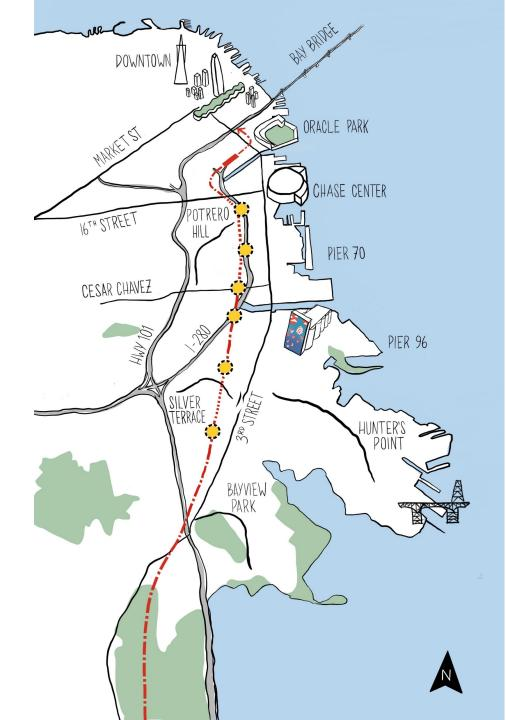
RAB STUDY COMPONENT		CURRENT IMPLEMENTATION EFFORTS		
1	Rail Alignment into the Salesforce Transit Center	Pennsylvania Avenue Extension + Southeast Rail Station Study		
2	Railyard Reconfiguration / Relocation	Railyards project		
3	Urban Form and Land Use Considerations	Railyards project		
4	Transit Center Extension/Loop	Potential consideration by others		
5	Boulevard I-280	On hold		

RACIAL AND SOCIAL EQUITY

 Following the passage of Commission Resolution No. 20738, staff conducted a review of the RAB Implementation work program.

Finding room for improvement, we:

- 1. Drafted equity evaluation memo to be issued for the RAB.
- 2. Amended the scope of the 22nd Street Station Location Study to include the new Bayview station concept.
- 3. Advocated successfully with Caltrain for pilot program for means-based fares for low-income riders and for permanent discount fare.



SOUTHEAST RAIL STATION STUDY (SERSS) UPDATE



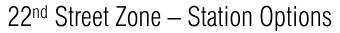




San Francisco County Transportation Authority



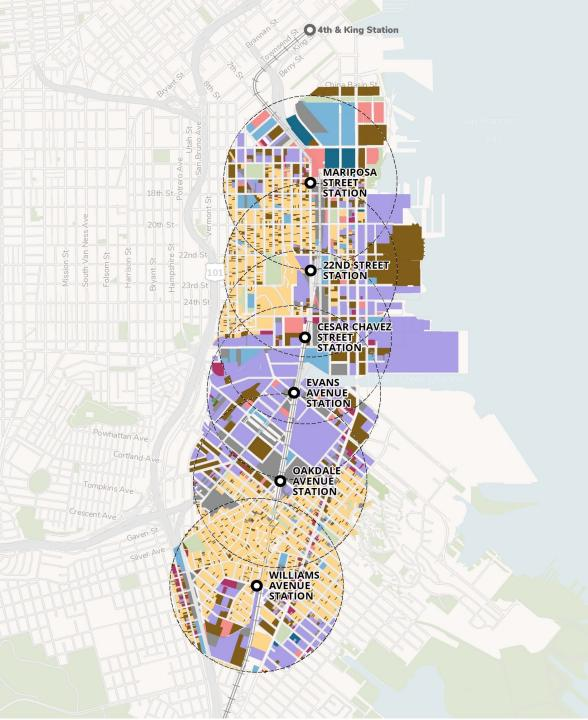
POTENTIAL STATION LOCATIONS



Bayview – Station Options

MAP LEGEND

O Station Options



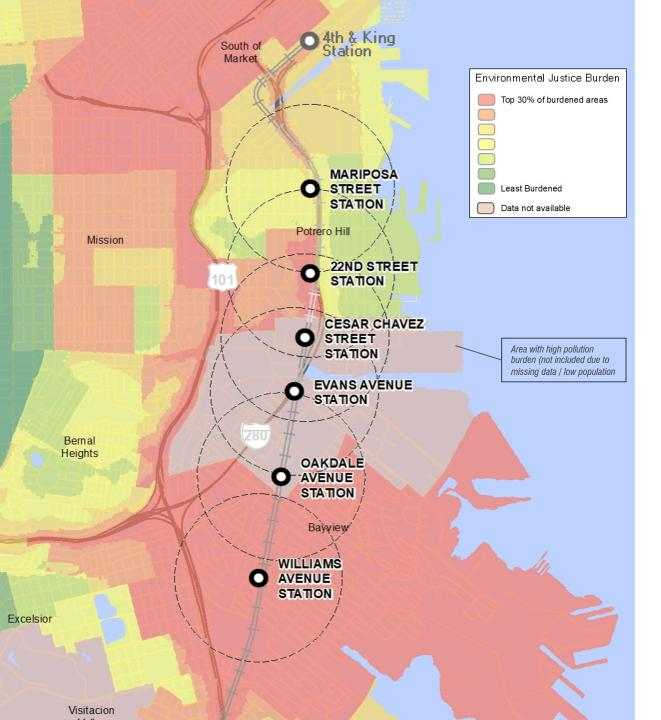
STATION AREA LAND USES

Land Use Categories

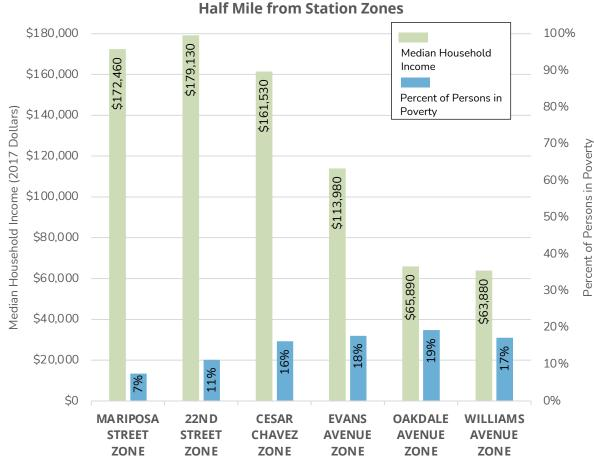
Residential
Mixed Uses
Retail, Entertainment
Hotels, Visitor Services
Medical

Ν

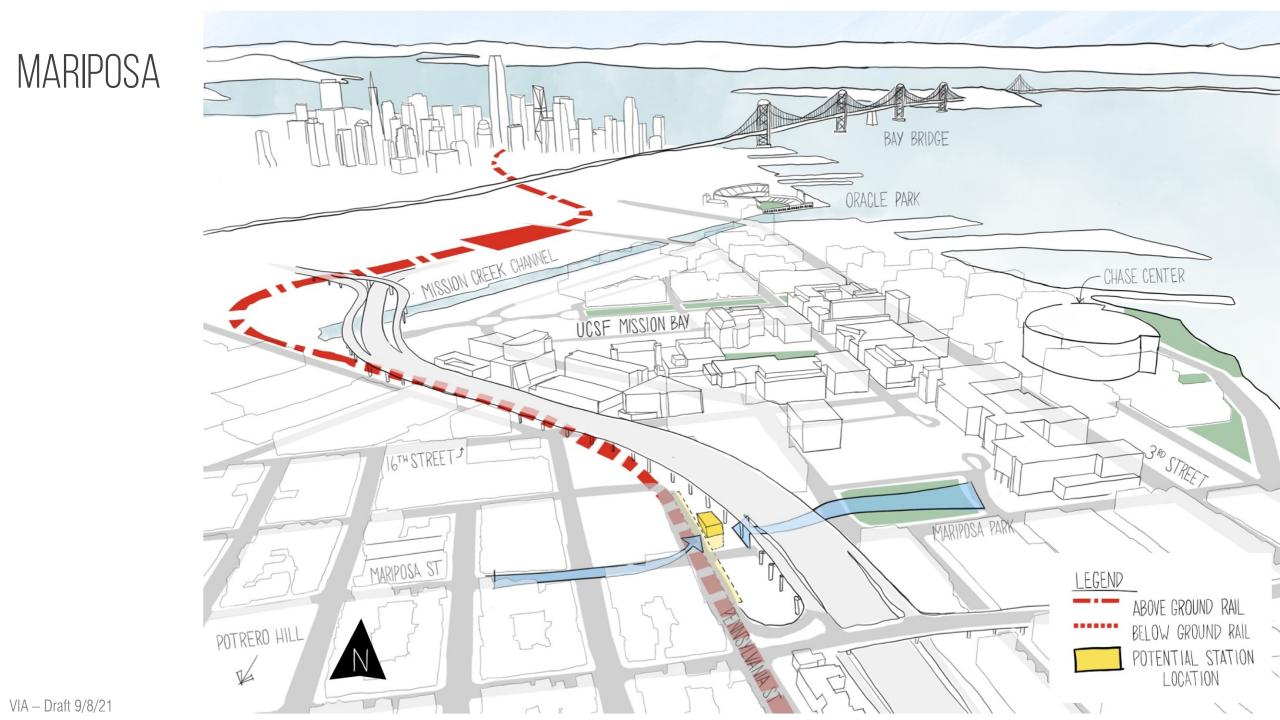
Cultural, Institutional, Educational
 Industrial (Production, Distribution, Repair)
 Office (Management, Information, Professional Services)
 Open Space
 Vacant



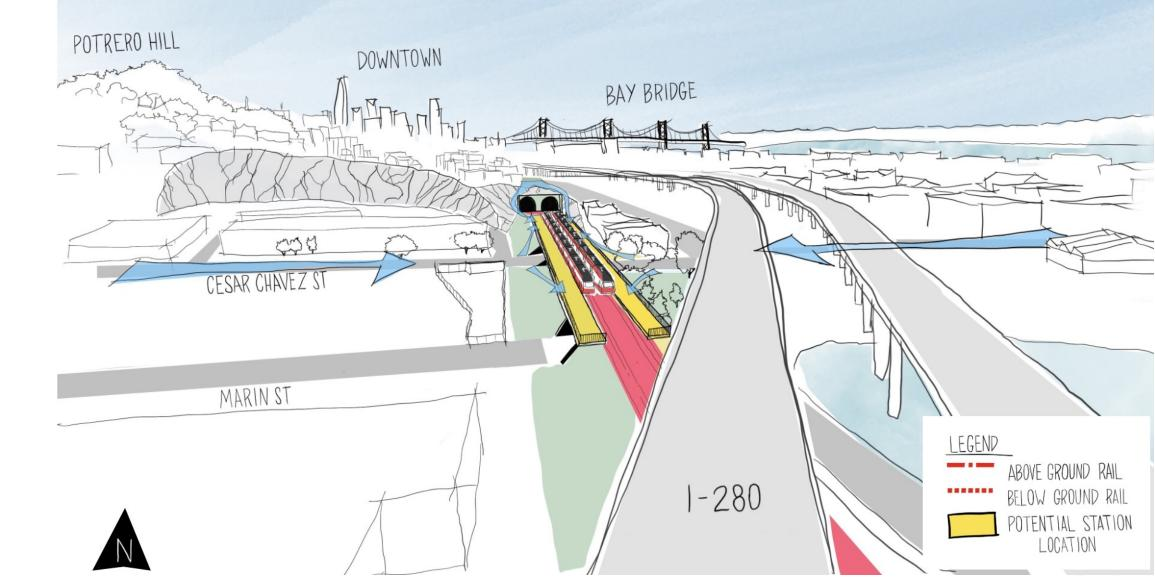
ENVIRONMENTAL JUSTICE COMMUNITIES

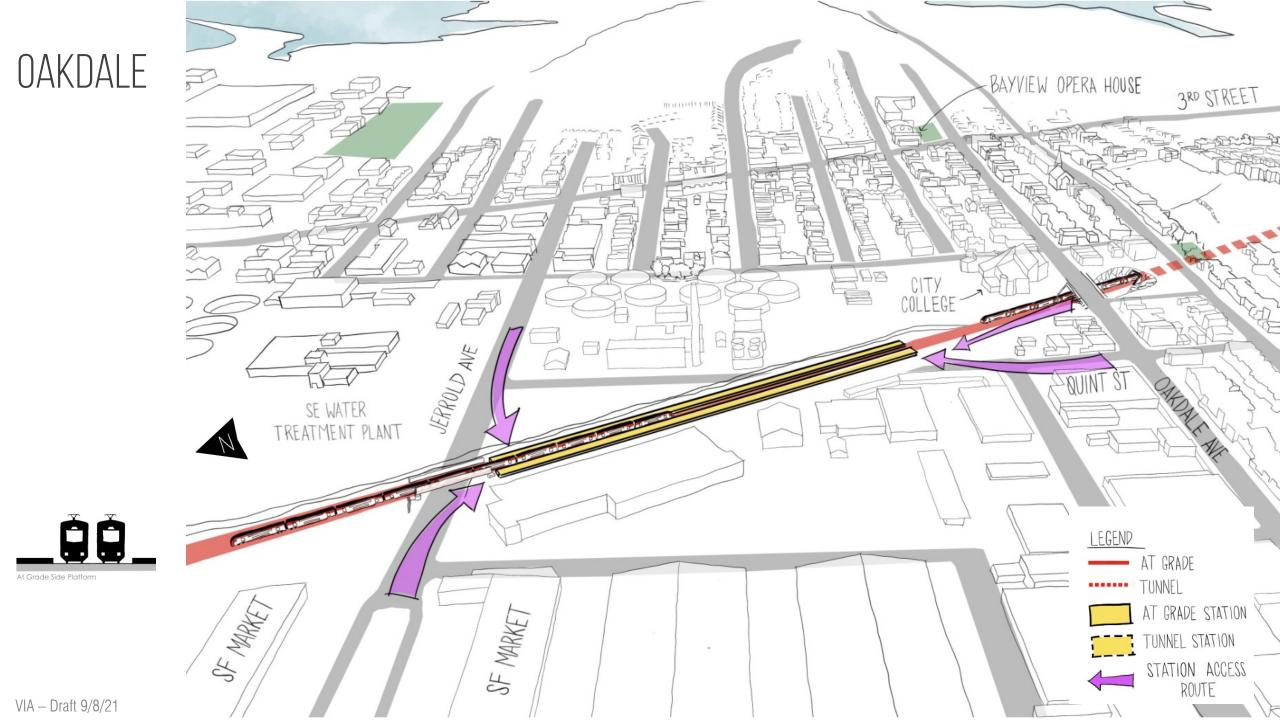


8



CESAR CHAVEZ







IMPORTANT DATES & OUTREACH

OCTOBER

- 10/7 and 10/9 Public Workshops Round 1
- 10/20 Caltrain CAC
- 10/21 Planning Commission
- 10/26 TA Board
- 10/27 TA CAC

NOVEMBER

• 11/4 and 11/6 Public Workshops Round 2

ATH & KING RAILYARDS UPDATE





KINGST

WWNSEND ST



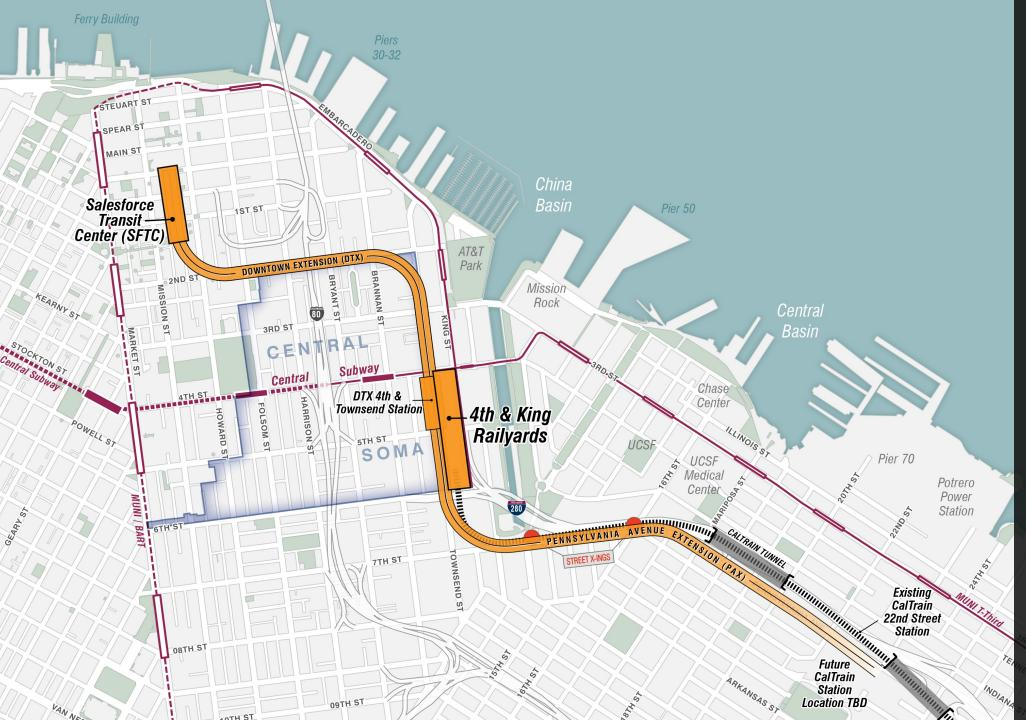
TNGRALL



San Francisco County Transportation Authority







TRANSPORTATION CONTEXT

- In 2019, 4th & King accounted for 20% of Caltrain's weekday ridership
- Caltrain's 2040 Service Vision: 180,000 riders/day, 8 trains per peak hour in each direction
- High-Speed Rail: 4 trains per peak hour in each direction
- Central Subway adjacent on 4th Street
- Downtown Extension adjacent on Townsend Street, connects to Salesforce Transit Center
- Pennsylvania Avenue extension (PAX), via 7th Street and Pennsylvania Ave
- Multiple freeway ramps
- Caltrain corridor
 electrification under way


LAND USE Context

- 19-acre site with active rail operations
- Railyards is a physical barrier
- Central SoMa plan: 8,800 units & 32,000 jobs
- Complex subsurface conditions: brownfield, landfill, utilities
- Future 5th Street bike/ped connection across Mission Creek
- Proximity to major event destinations
- Sea Level Rise inundation zone; action planning underway



Photo source: Sergio Ruiz

LAND USE DECISION MAKERS



COORDINATING PROJECTS ACROSS AGENCIES

TIMELINE OF WORK	2020	2021	2022	2023	2024	2025+
Caltrain 2040 Service Vision						
Southeast Rail Station Study						
Caltrain Preliminary Business Case						
Railyards Project Plan						
Pennsylvania Ave Extension (PAX)						
Downtown Rail Extension (DTX)						
California High Speed Rail (HSR)						



- International best practice focused on evidence-based decision making
- Focused on rail, transportation, and community needs
- Facilitates decision-making for complex issues
- Complete legal and economic analysis
- Supports San Francisco Development Agreement process

RAILYARDS: KEY TAKEAWAYS

1. Major transportation projects are gaining momentum

Currently underway - Caltrain electrification 2022 - Central Subway opens 2022 - High-speed rail releases Northern CA final environmental documents 2023 - DTX goal for federal grant

2. This is a generational opportunity

to address transit inequities, station resilience, and fund community benefits through vertical development

3. We are working together like never before

multiple formal agreements between agencies to align goals and coordinate community engagement

- 4. The Preliminary Business Case process will prioritize transportation needs at 4th & King, in order to maximize public benefits that follow
- 5. Public engagement will begin in 2022

THANK YOU QUESTIONS OR COMMENTS?

www.sfplanning.org/RAB www.sfplanning.org/SERSS

Doug Johnson

Transportation Program Manager Doug.Johnson@sfgov.org

Anna Harvey

Jeremy Shaw Senior Planner

Senior Planner



